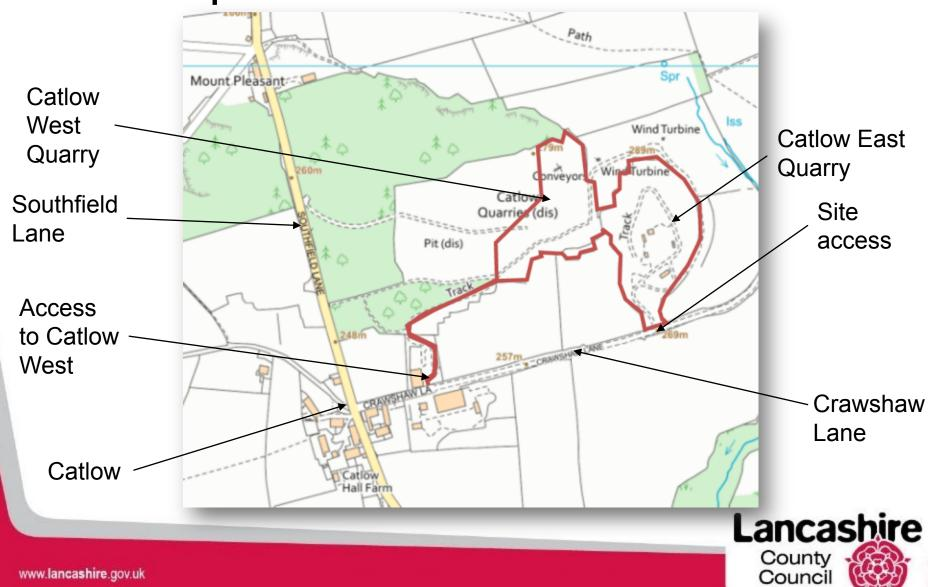
Pendle Borough: application number LCC/2022/0011
Removal of condition 6 (to allow crushing & screening of mineral) & variation of condition 23 (inert materials) of planning permission LCC/2020/0073 in relation to mineral working & site restoration at Catlow East Quarry, Catlow Fold Farm, Southfield Lane, Southfield, Lancashire

Pendle Borough: application number LCC/2022/0012
Removal of condition 18 (to allow crushing & screening of mineral) & variation of condition 26 (inert materials) of planning permission LCC/2015/0055 in relation to mineral working & site restoration at Catlow West Quarry at Catlow Fold Farm, Southfield Lane, Southfield, Lancashire



Planning application LCC/2022/0011 & 0012 Location plan



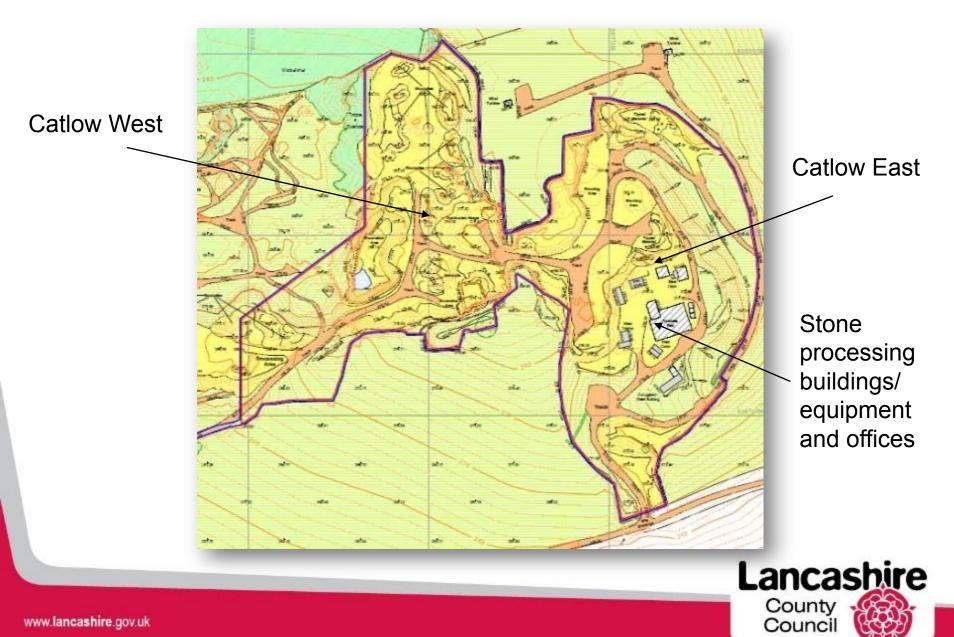
Planning application LCC/2022/0011 & 0012 Aerial view (taken in 2020)

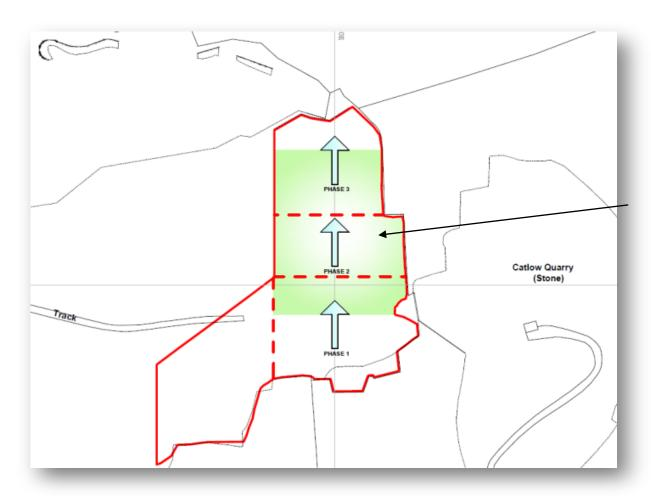
Catlow West Quarry



Catlow East Quarry







Catlow West crushing and screening activity (green area)





Catlow East Crushing and screening activity (green area)





Block stone working in Catlow West





Walling stone



Flagstones





Catlow East





Catlow East





Catlow East (eastern slope)





Catlow East (cutting shed)





Catlow East crushing plant





Catlow East (looking east from western side)





Catlow West





Catlow West powerscreen





Crawshaw Lane access





Catlow East quarry entrance





Crawshaw Lane at the junction with Southfield Lane Lancashire





Southfield Lane

