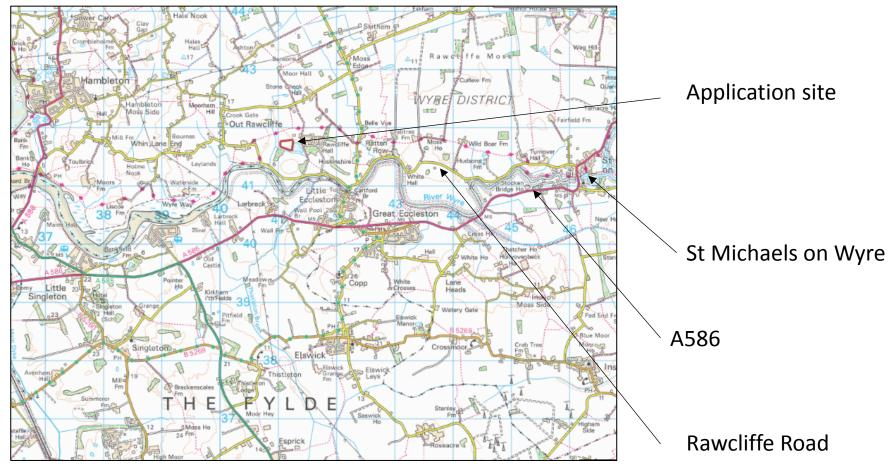
Planning Application LCC/2021/0030 Excavation of a lake and change of use of land to allow a commercial fishing lake associated with Pheasant Wood Fisheries. Fisheries at Crane Hall Barn Estate, Rawcliffe Road, St Michaels on Wyre

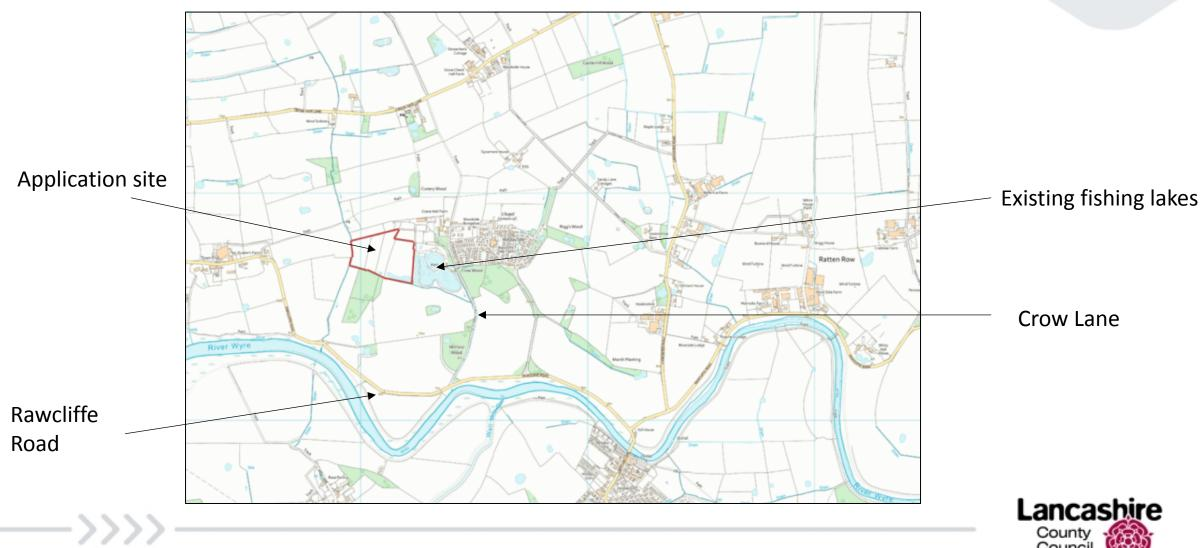


Planning Application LCC/2021/0030 – Location Plan





Planning Application LCC/2021/0030 - Location



Planning application LCC/2021/0030

Application site



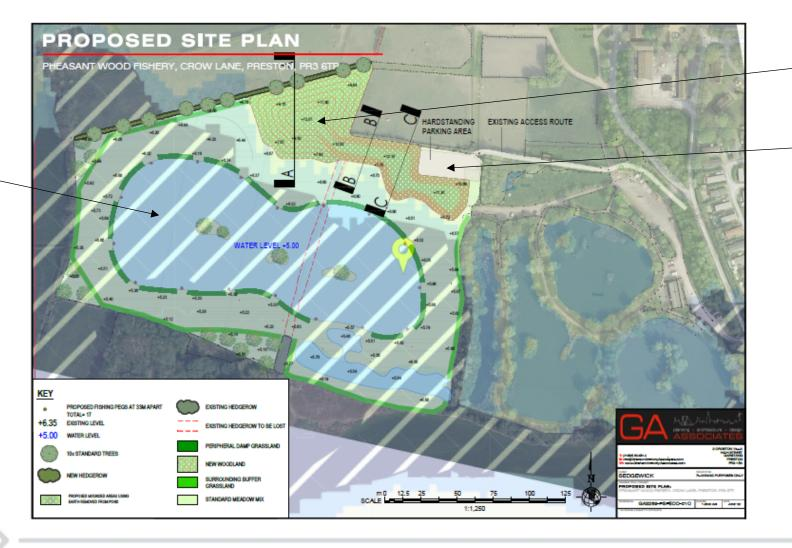
Existing fishing lakes

Crow Lane



Planning application LCC/2021/0030

Proposed Fishing lake



Proposed mounding

Proposed car park



Planning application LCC/2021/0030 – View of junction of Crow Lane and Rawcliffe Road





Planning application LCC/2021/0030 – View of Rawcliffe Road in St Michaels on Wyre (looking east)



